

Strategic Planning Committee

23rd February 2022

7a) 21/01950/FUL - Land At Broadfield Farm, Great Somerford, SN15 5EL

Proposed development of 21 residential dwellings, vehicular access from Broadfield Farm, ancillary works and associated infrastructure.

Recommendation: Approve with conditions and subject to S106

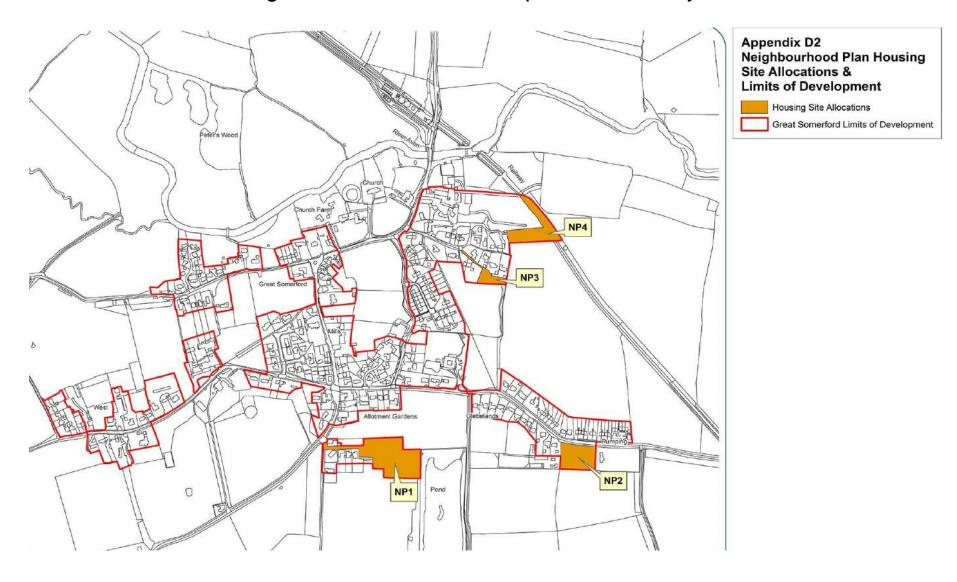




Site Location Plan

Aerial Photography

Neighbourhood Plan development boundary





Development site to the north east from PROW



Context of site from PROW looking north towards existing bungalows and site under construction



Site access



Site of Public open space / enhanced planting



View west from site towards PROW



View south down PROW

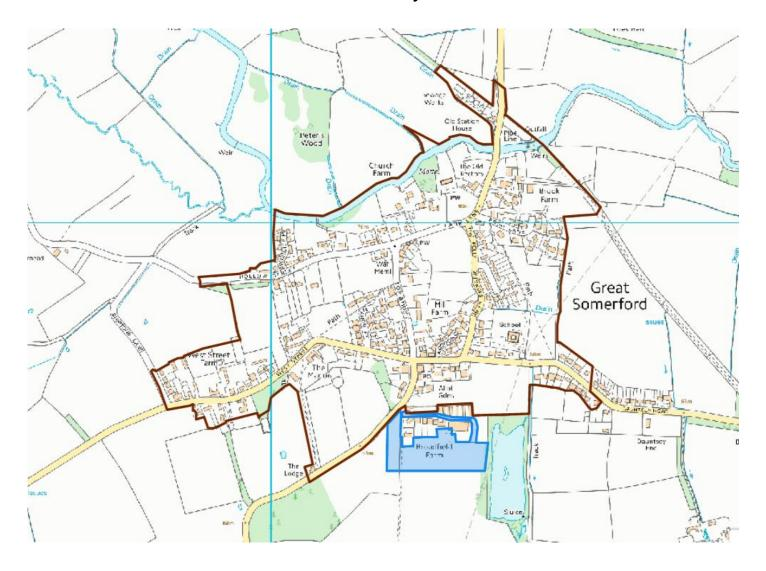


View north from PROW



View east from PROW across the site

Conservation Area boundary and site context

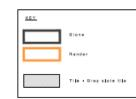


Site layout



Site layout including materials





SITE LAYOUT 1:500

Tenure Layout





SITE LAYOUT 1:500

Landscape Plan



Street Scenes





Street Scenes

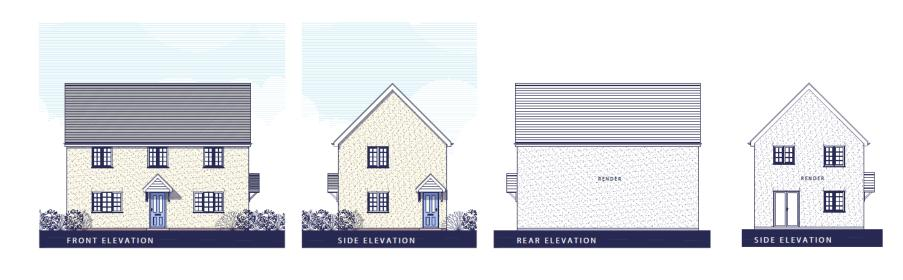









House Type 1 (Elevations and floor plans) Plots 7 & 8









House Type 2 (Elevations and floor plans) Plots 2, 3, 9, 10



House type 3 (Elevations and floor plans) Plots 1, 4



House type A (Elevations and floor plans) Plot 20



House type B (Elevations and floor plans) Plot 11, 13, 15, 17, 19, 21



House type C (Elevations and floor plans) Plots 5, 19







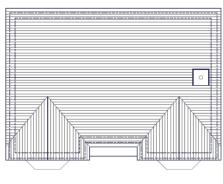




GROUND FLOOR PLAN



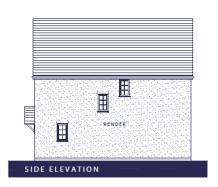
FIRST FLOOR PLAN



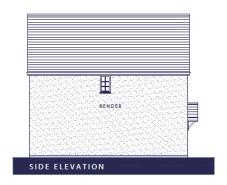
ROOF PLAN

House type D (Elevations and floor plans) Plots 6, 12, 14, 16

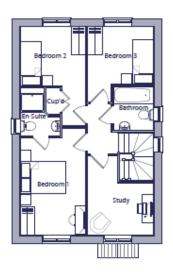















GROUND FLOOR PLAN

FIRST FLOOR PLAN

ROOF PLAN



Strategic Planning Committee

23rd February 2022